Copyright statement

This presentation was prepared for use at the IBRU training workshop *An Introduction to Technical Aspects of Maritime Boundary Delimitation* held in Durham on 11-13 September 2023.

The content of the presentation is copyright © of the author. The presentation may be used by workshop participants for non-commercial training purposes, subject to acknowledgement of the author and the workshop at which the presentation was originally made. All other uses of the presentation must be approved in advance by the copyright holder.

Questions concerning use of this presentation should be directed in the first instance to: Liz Buxton, External Relations & Marketing Manager, IBRU, Department of Geography, Durham University DH1 3LE, UK Tel: +44 191 334 1965 Fax: +44 191 334 1962 Email: e.a.buxton@durham.ac.uk

Thank you.







People. Development. Impact

Generating Maritime Limits

IBRU Training Workshop No.71 An Introduction to Technical Aspects of Maritime Boundary Delimitation 12 September 2023

Professor Clive Schofield, <u>chs@wmu.se</u> Head of Research, WMU/Sasakawa Global Ocean Institute World Maritime University, Sweden



Generating Maritime Limits

- Generating Maritime Limits from Normal Baselines
- Generating Maritime Limits from Straight/Artificial Baselines
- Potential Impacts of Sea Level Rise on Baselines and the Outer Limits of Maritime Claims
- Declaring and Fixing Baselines and Maritime Zone Limits



Contribution. Development. Impact.

1958 Convention on the Territorial Sea and the Contiguous Zone, Article 3

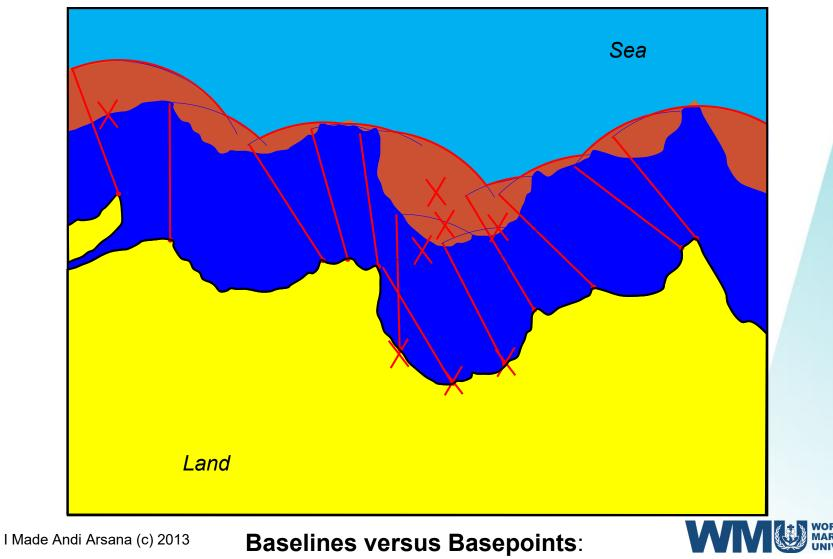
LOSC, Article 5

Except where otherwise provided in this Convention, the normal baseline for measuring the breadth of the territorial sea is the low-water line along the coast as marked on large-scale charts officially recognised by the coastal State.



Contribution. Development. Impact.

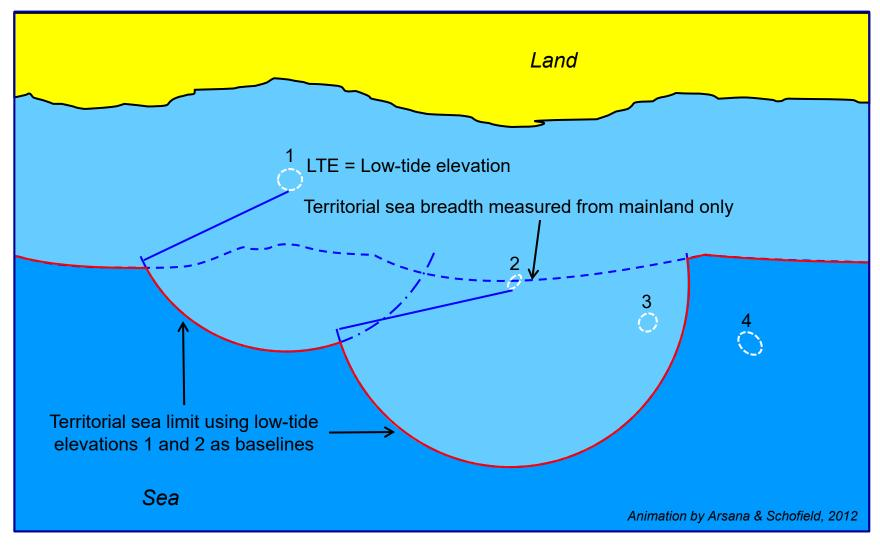
Normal Baselines and Maritime Limits



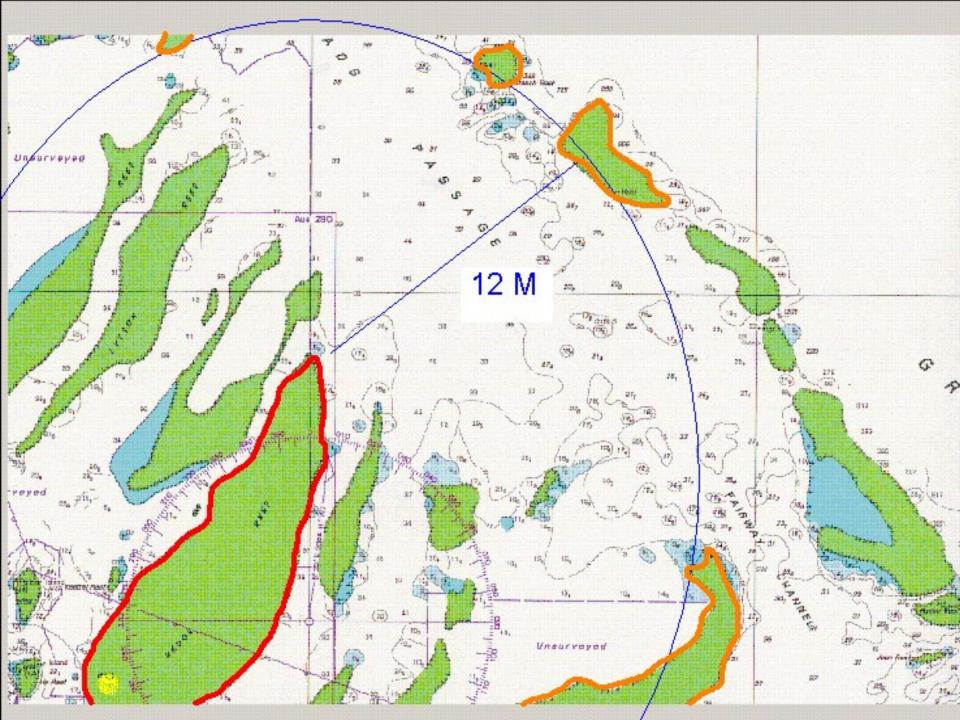
Not all of the baseline contributes to defining the limits of Contribution. Development. Impact.

maritime jurisdiction

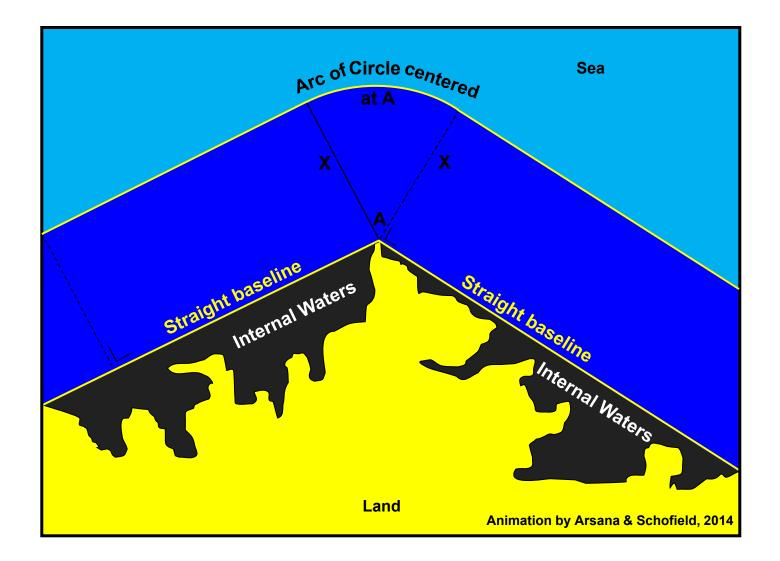
LTEs and Maritime Limits



Source: TALOS Manual (5th edition, October 2012)



Straight baselines and maritime limits





Implications of Dynamic Coastlines

- Coastlines have long been known to be dynamic features of the land/sea-scape
 - Depositional processes advance the position of the coastline
 - Glacial isostatic readjustment
 - Tectonic processes
 - Volcanism
 - Erosive forces
- Changing coast = "**ambulatory**" normal baselines?
- Exacerbated by sea level rise
- Implications for:
 - Limits and extent of maritime claims
 - Status of insular features
 - Delimitation of maritime boundaries
 - Maritime surveillance and enforcement



Contribution. Development. Impact.

Sea Level Rise and Potential Impacts on Baselines, Limits and Boundaries

- Sea Level Rise
- Impacts on baselines
- Impacts on limits and boundaries
- Response options



Contribution. Development. Impact.

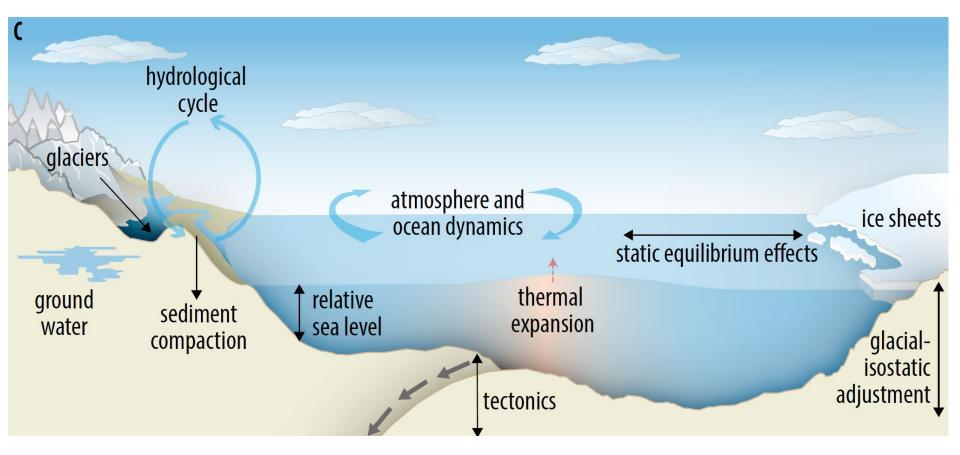
Key Drivers for Changing Sea Levels

- Sea level influenced by multiple factors: •
 - Ocean warming (expansion)
 - Glacio-eustatic processes influencing volume of water in the oceans - contributions from cryosphere a key uncertainty
 - Processes influencing the shape of land and oceans
 - Anthropogenic impacts
- Uncertainties of the scale and pace of sea level rise
- Significant spatial and temporal variability
 - Tidal complexity/variability
 - Influence of oceanic-atmospheric interactions (e.g. El Niño Southern Oscillation)



Contribution. Development. Impact.

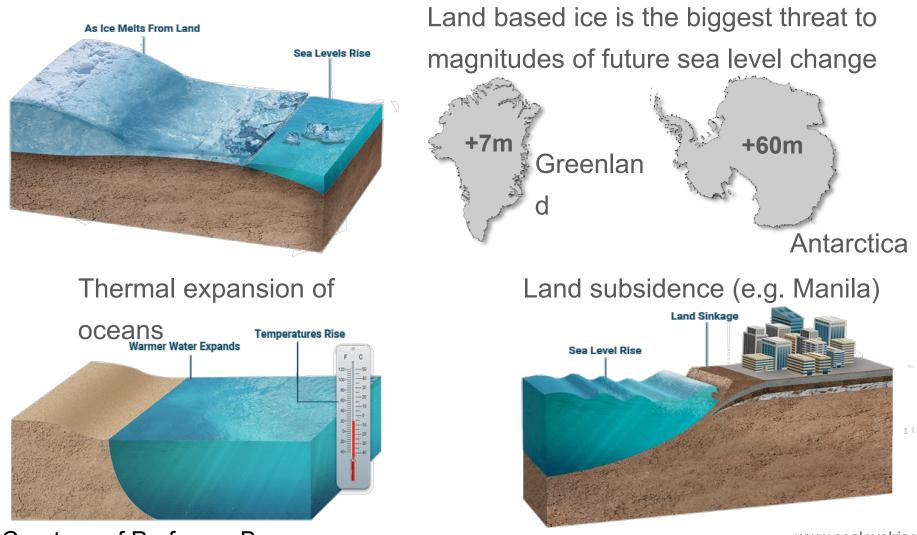
Changes in sea level are driven by a variety of global, regional and local scale processes that vary spatially and temporally



Courtesy of Professor Ben Horton

SEA LEVELS PAST, PRESENT AND FUTURE

DRIVERS OF SEA-LEVEL CHANGE



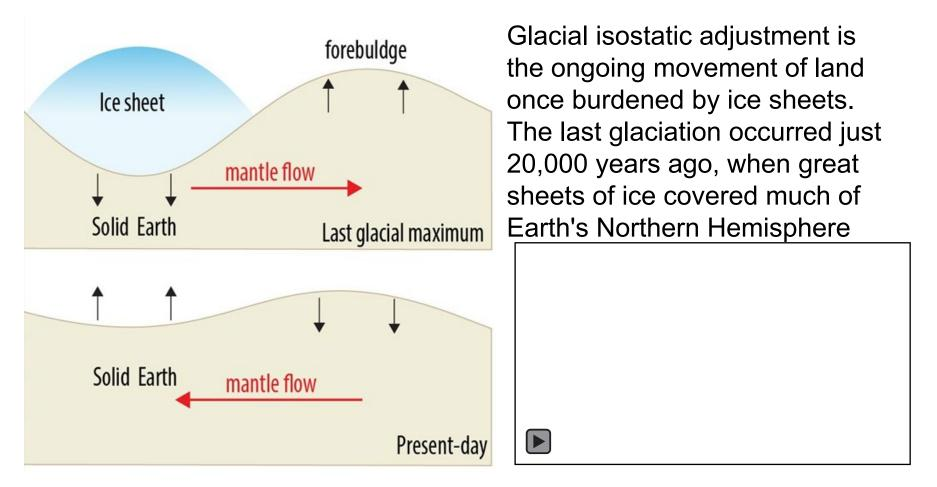
www.sealevelrise.o

SEA LEVELS

PAST, PRESENT AN

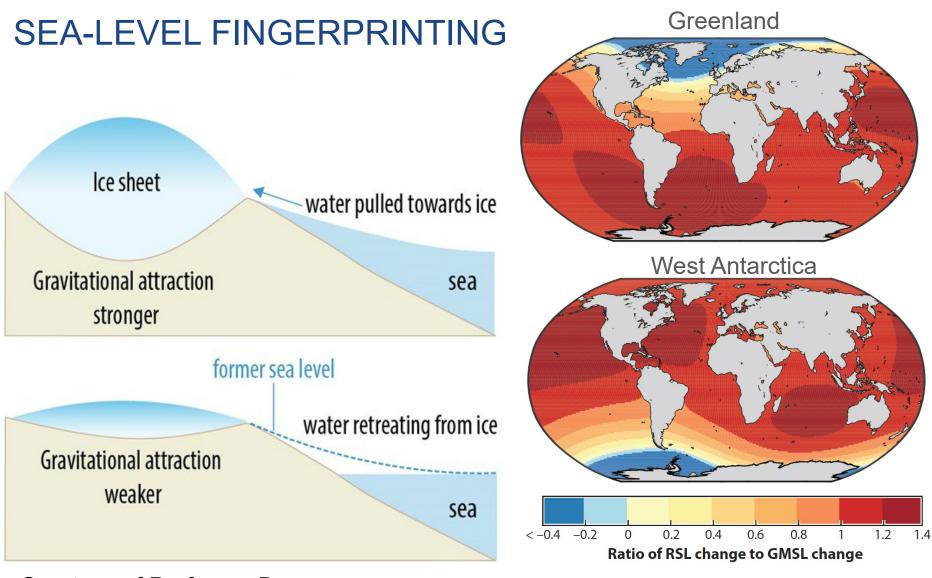
Courtesy of Professor Ben Horton

GLACIAL ISOSTATIC ADJUSTMENT



Courtesy of Professor Ben Horton

SEA LEVELS PAST, PRESENT AND FUTURE



SEA LEVELS PAST, PRESENT AND FUTURE

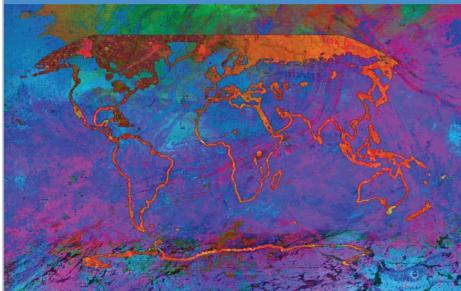
Courtesy of Professor Ben Horton

Climate Change 2021 Report: Sea Level Rise

- Average rate of SLR:
 - 1.3mm/yr, 1901-1971
 - 1.9mm/yr, 1971-2006
 - **3.7mm/yr, 2006-2018**
- GMSL rose faster since 1900 than any preceding century in at least 3,000 years
- Virtually certain that "sea level is committed to rise for centuries to millenia...and that it will remain elevated for thousands of years."
- Implications for coasts?

INTERGOVERNMENTAL PANEL ON CLIMATE CHANGE

Climate Change 2021 The Physical Science Basis






Working Group I contribution to the Sixth Assessment Report of the Intergovernmental Panel on Climate Change



Potential Impacts of Sea Level Rise



Caveats

- Sea level influenced by:
 - Ocean warming (expansion)
 - Glacio-eustatic processes influencing volume of water in the oceans – contributions from cryosphere a key uncertainty
 - Processes influencing the shape of land and oceans
 - Anthropogenic impacts
- Complexity of interacting drivers
- Uncertainties of the scale and pace of sea level rise
- Significant **spatial and temporal variability**
 - Tidal complexity/variability
 - Influence of oceanic-atmospheric interactions (e.g. El Niño Southern Oscillation)



Contribution. Development. Impact.

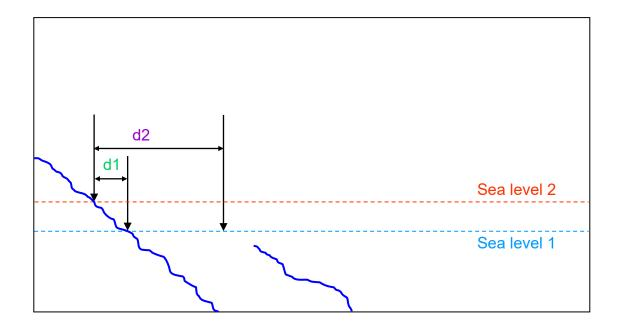
Sea Level Changes and Coasts

- Sea level rise will have greater horizontal impacts on • low-elevation, shallow gradient coasts
- Coasts change/adapt both vertically and horizontally with • sea level
- Complex feedbacks between changing sea levels and • coastal morphology
 - Sea level does not 'march up the contours'
 - Beware of 'bathtub modelling'!
- Distinct responses of coastal ecosystems •
 - Mangroves
 - **Coral Reefs**
- Basepoints versus baselines •
 - Outer limits of EEZ less susceptible to change compared to territorial sea limits



Contribution. Development. Impact.

Implications of Coastal Gradient



d2 is significantly longer than d1 The less the gradient of the coast, the longer the impact will be.



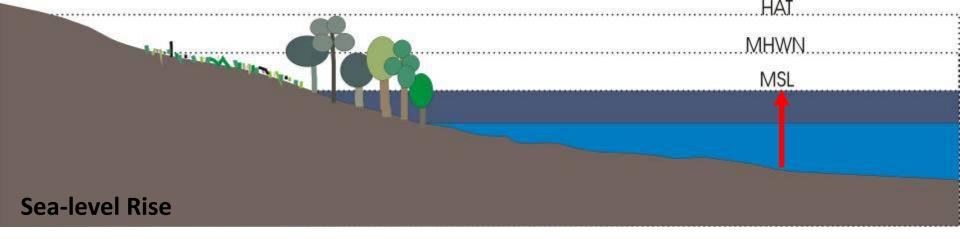
Contribution. Development. Impact.

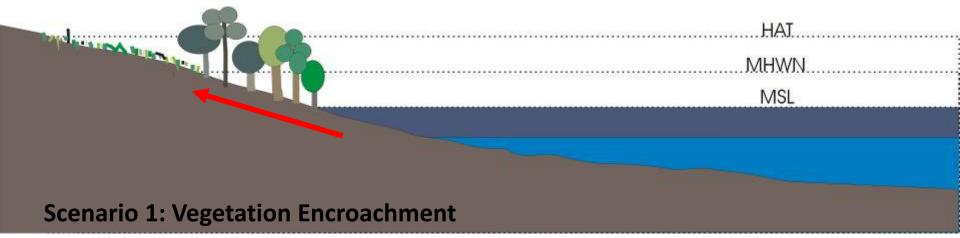
Increasingly Contested Coasts

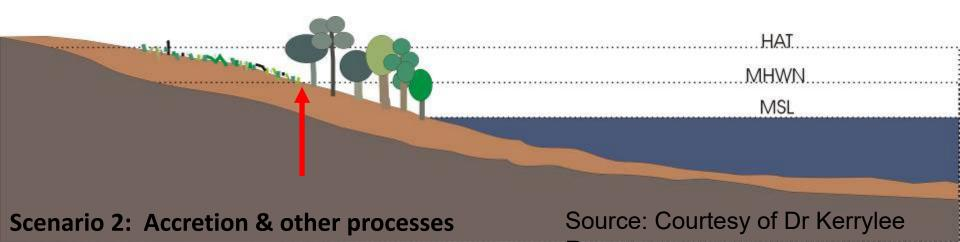
- Longstanding trends in population movements: rural/urban, inland/coastal
- Increasing concentration of population/development in the coastal zone
 - c.40% of global population within 100km of the coast
- Result: Increasing "coastal squeeze"
- Coastal landscapes/ecosystems under pressure and increasingly contested
- Results in loss of vital ecosystem services, including coastal protection



Contribution. Development. Impact.

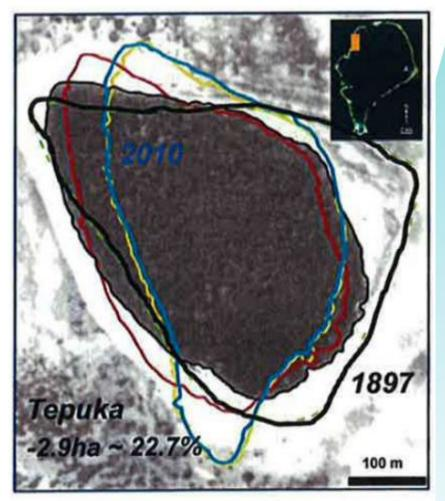






Stability and Change in Reef Baselines

- While the reef edge may be stable the location and size of islands on reefs may change
- e.g. Funafuti Atoll, Tuvalu (1897-2010)
- Islands on reef exhibit significant change and mobility
- 31.3% increase in land area
- **BUT**: dire prospects for tropical corals in context of ocean warming and acidification

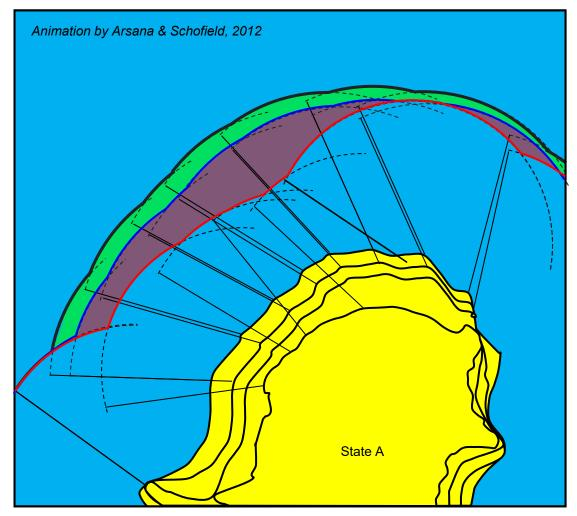


Source: Paul Kench, University of Auckland



Contribution. Development. Impact.

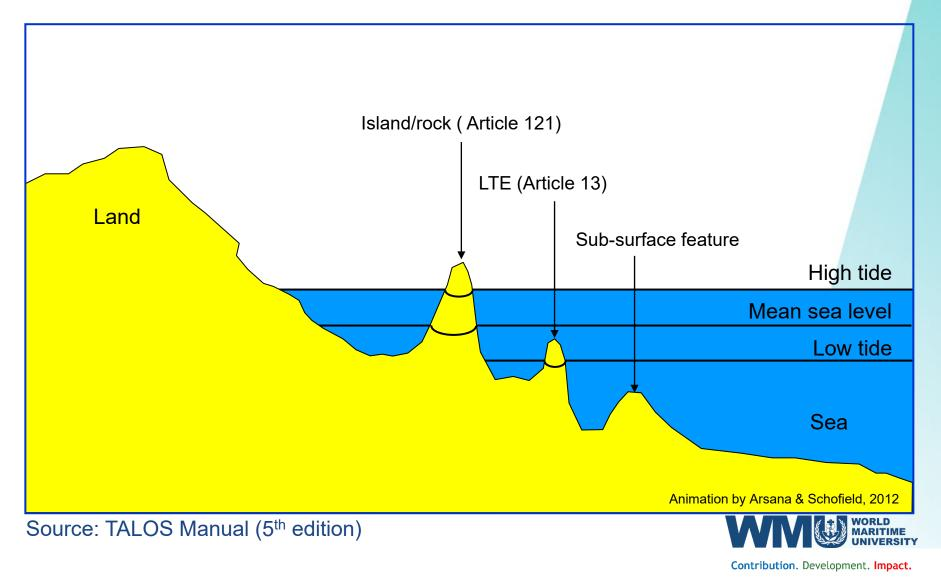
Impacts on Baselines and Outer Limits





Contribution. Development. Impact.

Impacts on Islands?



Implications for Maritime Boundaries

Stability of international boundaries

- Hold a privileged position under the international law of treaties
- Not subject to change even in the case of fundamental change of circumstance
- Applicable to maritime as well as land boundaries?

"maritime delimitations, like land boundaries, must be stable and definitive to ensure a peaceful relationship between the States concerned in the long term" (Bangladesh-India case, 2014)



Contribution. Development. Impact.

Response Actions

Retreat

- allow coast to find new natural equilibrium
- politically and practically unpalatable?



Contribution. Development. Impact.

Impacts of Climate Change on Arctic Coasts



Drew Point, Beaufort Sea, Alaska



Herschel Island, Beaufort Sea, Canada



Shishmaref, Chukchi sea,



Vize Island, Kara Sea, Russia



Response Actions

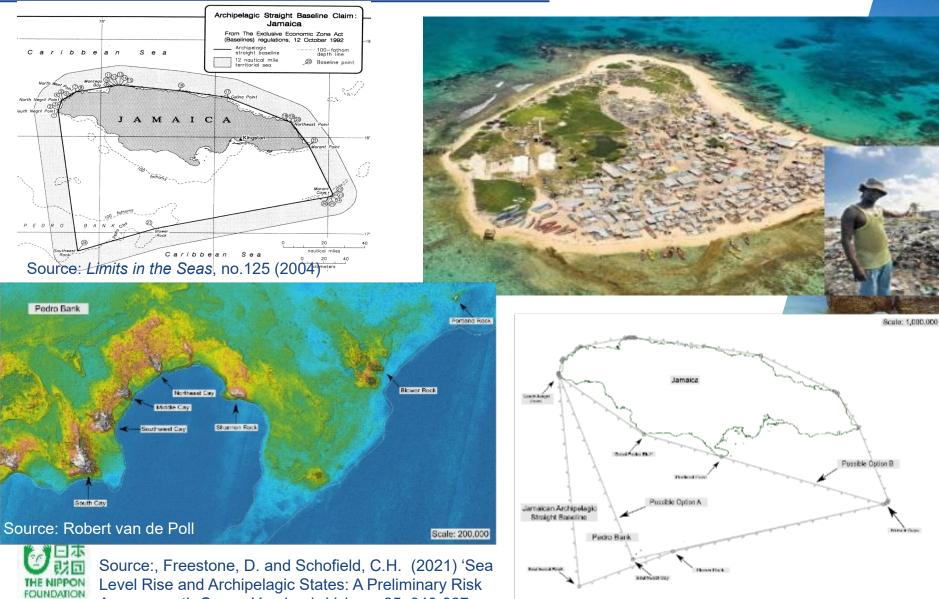
Retreat

- allow coast to find new natural equilibrium
- politically and practically unpalatable?
- Defend
 - construct (expensive) sea defences
 - risk of unanticipated and unwelcome consequences elsewhere along the coast?



Contribution. Development. Impact.

Preserving Archipelagic Baselines



Assessment', Ocean Yearbook, Volume 35, 340-387.

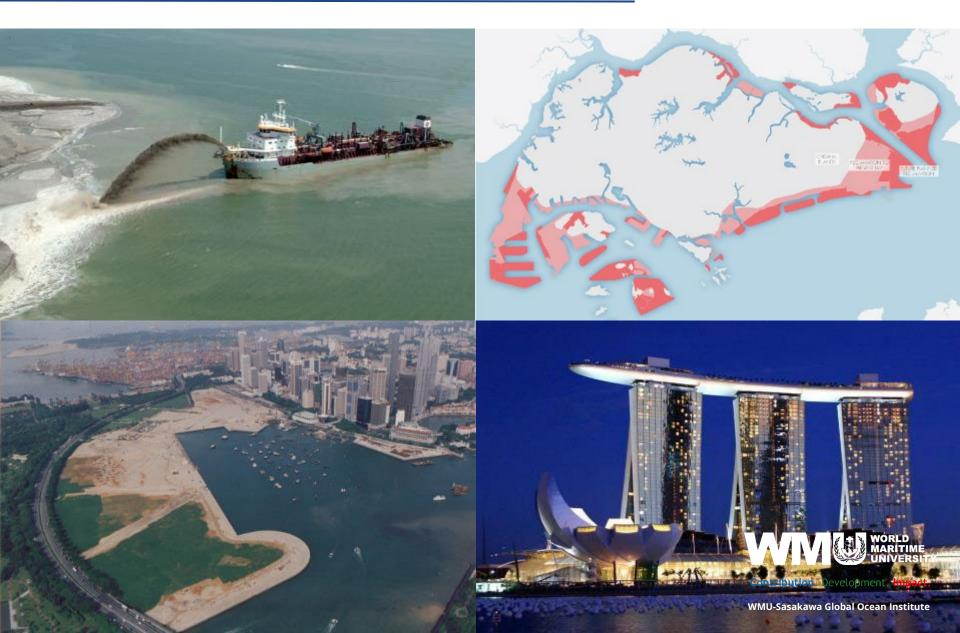
Jamaica's Southern Cays



Southwest Rock (1m elevation)



Alternatively...Advance (like Singapore)



Feasible for Kiribati?

- EEZ: 3,441,810 km²
- Land area: 811 km²









Contribution. Development. Impact.

Working for Maldives?

- Capital, Malé, densely populated and surrounded by sea wall
- Artificial island of Hulhumalé
- 3m+ above sea level
- "City of Hope"
- 240,000 population planned?







Floating Communities



Floating Islands



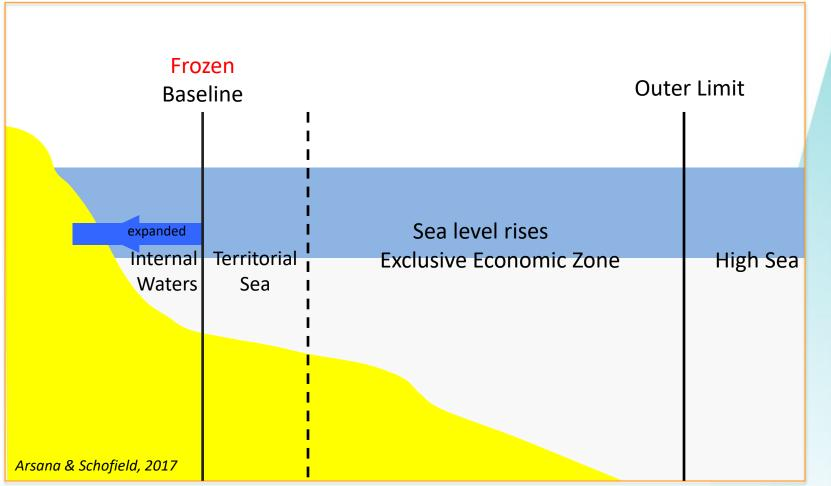
Legal Response Options

- Freeze the baselines (and limits)
- Freeze Limits
 - Freeze the territorial sea limit
 - Freeze EEZ limits
- Pros and cons to these options
 - Note work of the International Law Association (ILA)
 Committee on International Law and Sea Level Rise
 - International Law Commission (ILC) Study Group also initiated



Contribution. Development. Impact.

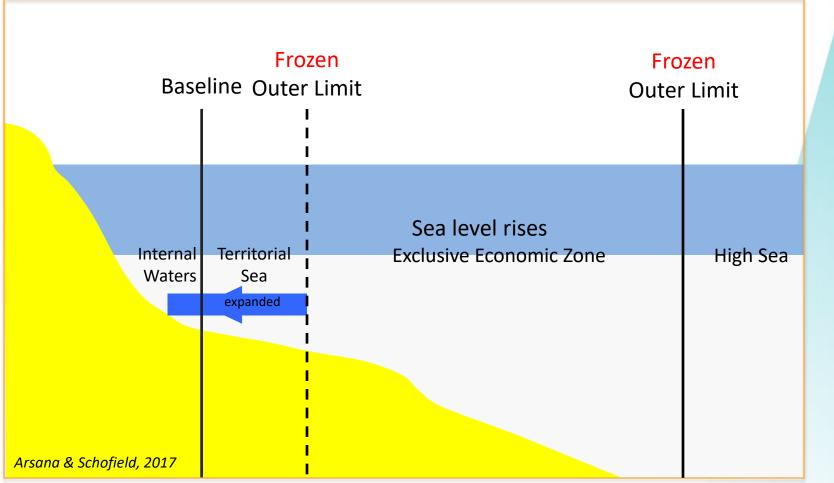
Freezing Baselines





Contribution. Development. Impact.

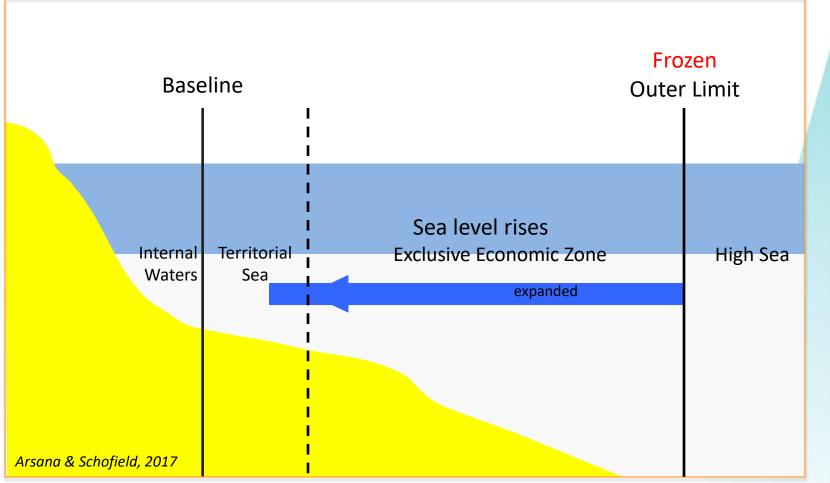
Freezing Outer limits: Territorial Sea





Contribution. Development. Impact.

Freezing Outer limits: EEZ





Contribution. Development. Impact.

Pros and Cons?



· · ·

Pros and Cons?

• Pro:

- Vulnerable States from climate change impacts that they have often done little to cause
- Retention of existing rights
- Fixing baselines arguably permitted by the LOSC?
- Separation of charts versus coordinates of limits and boundaries

• Con:

- Legal fiction?
- Risk to navigation?
- If limits fixed baselines still reflect the reality of the coast
- Limits broader than allowed
- Land no longer dominating the sea?
- Prevents high seas/Commons expanding global public interest concern?

Contribution. Development. Impact.

International Law Association Resolution, 2018

 Based on proposal of ILA Committee on International Law and Sea Level Rise:

"on the grounds of legal certainty and stability, provided that the baselines and the outer limits of maritime zones of a coastal or an archipelagic State have been properly determined in accordance with the 1982 Law of the Sea Convention, these baselines and limits should not be required to be recalculated should sea level change affect the geographical reality of the coastline "

ILC Study Group on Sea Level Rise Established in 2019



Emerging State Practice

- To provide maritime jurisdictional clarity and certainty
- BUT once established these 'lines in the sea' defining baselines, limits and boundaries will not move in the future in keeping with the *Pacific Oceanscape* regional Action 1B "to Ensure the Impact of Climate Change and Sea-Level Rise does not result in reduced jurisdiction of PICTS"
- Multiple declarations from Pacific leaders that maritime baselines, limits and boundaries should be fixed in perpetuity regardless of sea level rise



Declaration on Preserving Maritime Zones in the Face of Climate Changerelated Sea Level Rise, 2021

- Pacific Islands Forum 6 August 2021
- Unlike previous declarations, statements made in definitive terms
- Affirms that the text of LOSC does not impose any obligation to "keep baselines and outer limits of maritime zones under review" nor to "update charts or list of geographical coordinates" once deposited with the UN



Contribution. Development. Impact.

Declaration on Preserving Maritime Zones in the Face of Climate Changerelated Sea Level Rise, 2021

In the future, having "established and notified our maritime zones to the Secretary-General of the United Nations, we intend to maintain these zones without reduction, notwithstanding climate change-related sea level rise" and further they "do not intend to review and update the baselines and outer limits of our maritime zones as a consequence of climate changerelated sea level rise"

Contribution. Development. Impact.

Declaration on Preserving Maritime Zones in the Face of Climate Changerelated Sea Level Rise, 2021

Clear statement of intended future practice: "Proclaim that our maritime zones, as established and notified to the Secretary-General of the United Nations in accordance with the Convention, and the rights and entitlements that flow from them, shall continue to apply, without reduction, notwithstanding any physical changes connected to climate change-related sea level rise."



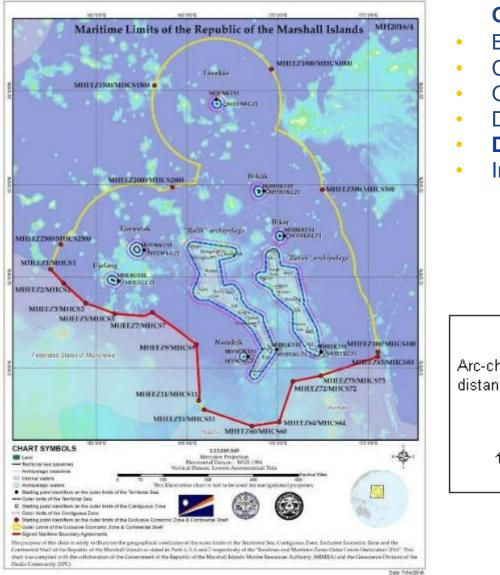
Contribution. Development. Impact.

Emerging State Practice

- Significant progress in region maritime boundary delimitation
 - Doubling of number of agreements 2005-2015
- Unilateral fixing of baselines, limits and boundaries
- Coupled with deposit of information with UN Secretary General via DOALOS
 - e.g. Marshall Islands Declaration (2016)



Marshall Islands Declaration, 2016

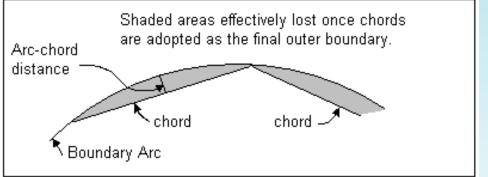


Comprehensive definition of:

- Baselines
- Closing lines
- Outer limits of all maritime zones
- Deposited with UN
- Declaration 451 pages long!

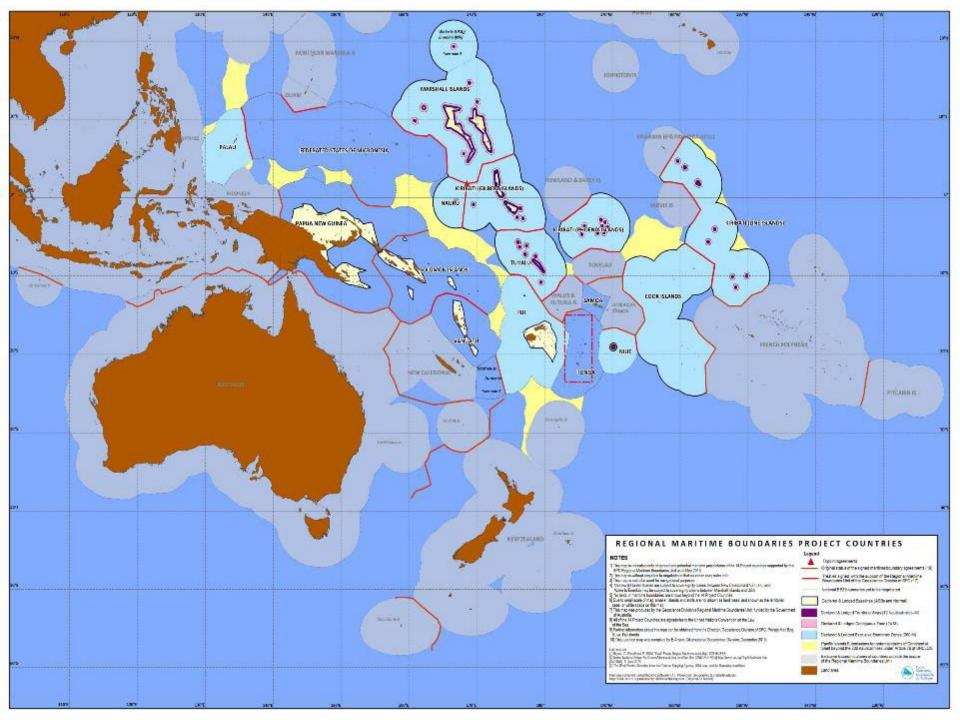
Implications:

- Does the land no longer dominate the sea?
- Opposable to other States?
- Distinction between limits and boundaries?





Contribution. Development. Impact.




Conclusions

- Climate and Oceans fundamentally intertwined in scientific as well as law and policy terms
- Climate change will have enormous impacts on the Ocean
- Significant implications for the international law of the sea
 - e.g. in relation to the definition of baselines, delineation of the outer limits of maritime zones and delimitation of maritime boundaries
- An evolving area of international law



Thank you!



Economist.com

Source: The Economist, 17 April 2019



Contribution. Development. Impact.